Satellite Visualizer



Team Members: Curtis Batters, Joseph Corona, Eben Fuentes, Angel Gutierrez Sanjuan, Zhuowen Li, Dennis Martinez, Rosa Saldivar, Sanskar Thapa, Kevin Ortez

Faculty Advisor: Dr. Zilong Ye







Objective

Our goal is to make a web app that visualizes satellite positions over time.

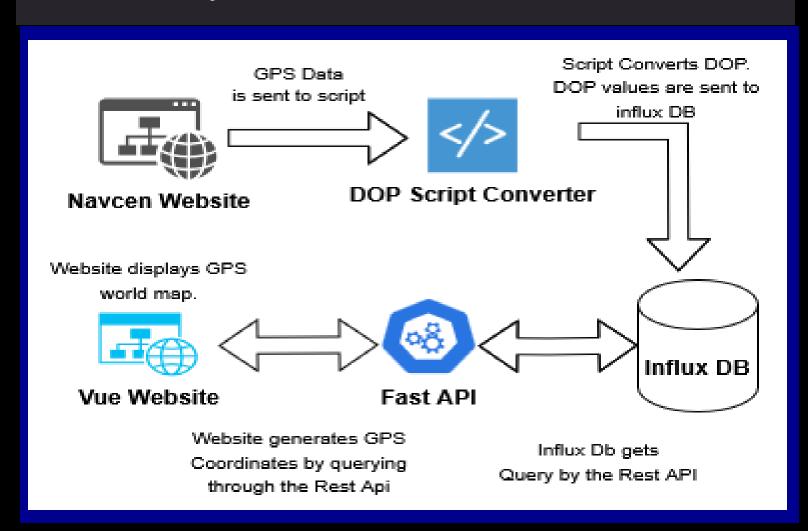
Objectives are the following:

- Modernize
 existing project to
 use up-to-date web
 frameworks
- Visualize satellite
 data over a map of
 the Earth over
 time

Background

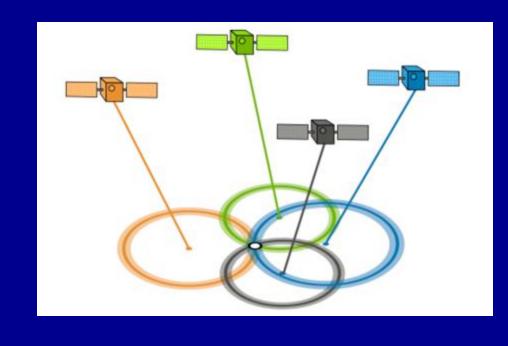
- GPS accuracy is influenced by satellite positioning geometry, measured using DOP (Dilution of Precision).
- DOP is a numerical representation of satellite alignment. The lower the DOP value, the better the positioning accuracy.

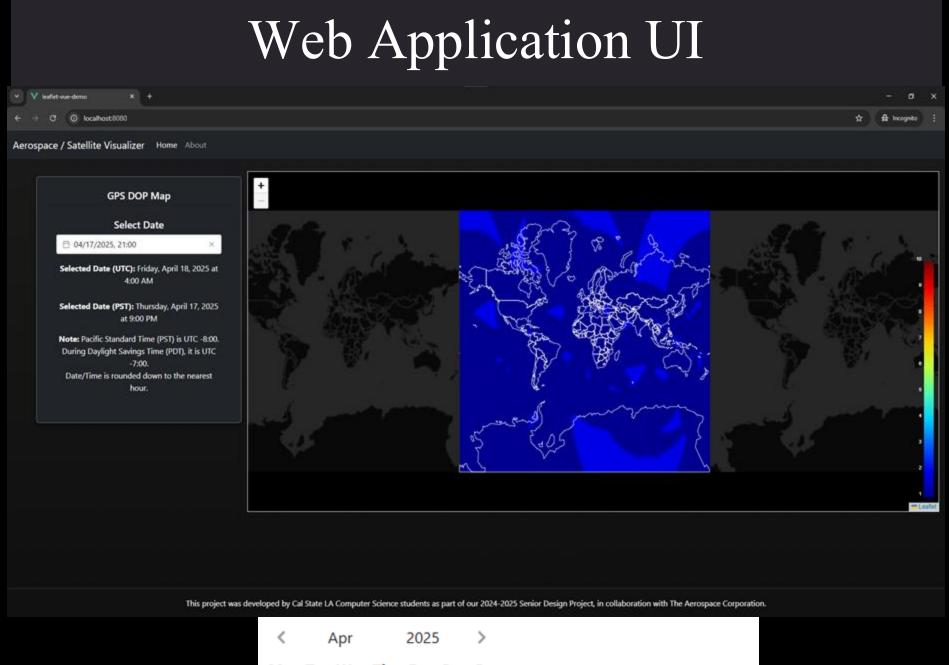
System Architecture

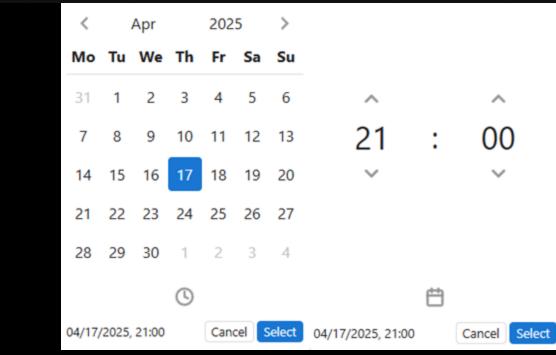



What is DOP?

Dilution of Precision (DOP) reflects how satellite geometry affects GPS accuracy. When satellites are well-positioned and there are enough of them, DOP is low and accuracy improves. When satellite positions are less favorable, DOP increases and accuracy drops. PDOP is a type of DOP that specifically measures 3D position accuracy.









Results





The figure on the left represents our result after selecting April 17th, 2025 at 1 PM. The figure on the right corresponds to the exact same date and time as displayed on the Federal Aviation Administration's website, confirming consistency between our findings and official data.

Conclusion

- Developed a responsive user-friendly web application to visualize PDOP data on a 2D world map.
- Enabled user interaction through:
 - Date/time picker for custom timestamp selection
 - Zoom functionality
 - Real-time hover-based PDOP value display
- Streamlined data visualization by replacing CSV-based frontend input with API integration connected to an InfluxDB v1.8 database.
- Integrated web scraping from navcen.gov to retrieve the SEM almanac for each date selected, ensuring accurate satellite data for each query.
- Optimized backend performance by filtering DOP queries by timestamp, reducing map loading time from ~60 seconds to ~5 seconds.
- Visualizations were confirmed to be accurate by a GPS subject matter expert at The Aerospace Corporation and FAA website.